

Baroon Catchment Care Group

Seqwater FOR LIFE



Nadi Lane, August 2023



Riparian Condition Improvement & & Agricultural Practice Improvement

Upper Alcorn Creek Riparian Fencing

- 1500 Trees planted March 2023
- LEG funding for the tubestock and weed control





Falls Creek Revegetation & Wildlife Corridor



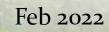
LEG – Targeted weed control around dam




- Dam overflow repaired with concrete matting
- Erosion scold has been ripped, mulched and replanted

Erosion and Sediment Control Program







March 2023 – before project commencement

• Landslip and gully erosion causing sedimentation and turbidity in Obi Obi Creek.




Sub surface drainage

- Geofabric
- Ag pipe
- 40 mm screenings

Concrete matting used to prevent any gully erosion occurring.



Landslip Site – Fenced, subsurface drainage, concrete matting and revegetation (350 stems)



- Dam overflow repaired and then protected with concrete matting.
- Fencing and revegetation to strengthen the riparian zone

Witta

• 500 Hoops and Bunyas Planted, linking with previous landslide plantings

POUR AREA IN LOSS OF CH

Witta

300 Hoops and Bunyas Planted





Falls Creek

- 2500 Trees planted, linking with previous landslip plantings
- Completed yesterday



• Landholder's property is very important, due to its location to Sequater offtake.



- Numerous areas of instability are present in the planting area
- 10% of the trees planted were Bunyas (250), to assist with the stabilisation over time

Bridge Creek

- Access tracks upgraded with gravel and piped crossings.
- 6,000 trees under maintenance.
- 3,000 trees to be planted once drainage wells have been completed (ESC Program).
- 2,000 trees to be planted (RCI & API program).




- Landholder supplied two black max pipes for the crossings
- 4 Pipes installed
- 5 loads of gravel spread over the track in key spots.





Feb 2022 damage – Leading into Bridge Creek




The wells will capture the water and then it will be piped to a tank and trough to be used for stock water Moisture moves through the soil profile and then falls into the subsurface drainage, which then flows to the well, and then into poly pipe and away from the slip zone.





Subsurface drains – Capture water moving through the soils profile Poly pipe takes water away from the slip zone, that collects in the pipe



Well 2 - Completed with subsurface drainage running to the two rocks



Site 1 - Completed




- 31-5-23 -5,760 L/Day
- 26/7/23 -3,927 L/Day





Site 2 – Wells installed, further subsurface drainage to be completed.








April/May 2023 – 3,000 trees planted into main slip



- 850 trees planted at the end of May.
- The diversity of root systems will assist the stabilisation of the site.


Trees planted into the site, between the hoops and bunyas

Good access and mowing from the landholder assisted in being able to get the planting done very efficiently.




Nadi Lane 10-8-2023

• One area left to plant – 400 trees



Bridge Creek (fencing, weeed control & revegetation)


• Creek system with large areas of instability



• Weed Control – New contractors undertaking brushcutting



Creek fencing – 900 m



Fencing will allow for the revegetation along the creek, and lead to stabilisation of landslip prone areas.



- 700 trees to be planted
- Links with previous Bridge Creek planting



Future stabilisation project – linking with Bridge Creek

Maintenance



A full run of maintenance has been undertaken – the dry, cold weather has allowed us to catch-up.